August 3, 2005 template version Assessment of Invasive Species in Indiana's Natural Areas

*****OFFICIAL ASIAN BUSH HONEYSUCKLE** (*Lonicera maackii, morrowii, tatartica,* and *x bella*) **ASSESSMENT*****

Answers are <u>underlined</u> and in **bold**, comments are inserted in *italics*

Members of August 7, 2003 assessment subcommittee: Ellen Jacquart, Ken Collins, Bob O'Neill, Paul Labus, Don Miller, Mike Cline, Dave Heckler, Lee Casebere

Invasive Ranking Summary	Score		
Ecological Impacts	64.5		
Potential For Expansion	33		
Difficulty of Management	37		
Total Score:	134.5 Hig	h	
<i>Rankings:</i> $Low < 45$, <i>Medium</i> $45 - 80$, <i>High</i> > 80			

Contents of the Assessment:

Section I – Invasion Status. Determines whether the species being evaluated is invasive in Indiana.
Section II – Ecological Impacts of Invasion. Evaluates the significance of impacts of the species.
Section III – Potential for Expansion. Evaluates the actual and/or potential expansion of the species.
Section IV – Difficulty of Management. Evaluates how hard it is to control the invasive species.
Section V – Commercial Value. Evaluates how valuable the species is economically in Indiana.

Questions in Sections I - V may direct you to one or more of the following sections for particular invasive species: Section A. For species which have impacts limited to a few sites, assesses the potential for further spread. Section B. For species which have medium impacts but high value, assesses whether species could be used in specific circumstances that would prevent escape and invasion.

A worksheet for use with the assessment is found on page 9.

Automatic Exemption From the Assessment

Is this species listed on any federal or on an Indiana state noxious, or prohibited plant lists? If **YES** then do not proceed with assessment but indicate a conclusion of

Do not use this plant on the front of the response form.

If <u>NO</u> then go to Section I.

Section I

Invasion Status

1-a Current Invasion in Indiana

 Does this species occur in any natural areas in Indiana? If NO then go to Section III-c. <u>If YES then go to 1-a 2.</u>
 2. Does it ONLY occur in natural areas of Indiana because it has persisted from its previous cultivation (e.g., in abandoned farmland or homesteads)? If YES then go to Section III-c. <u>If NO then go to Section 1-b (below).</u>

 Edited by Pia Marie Paulone, March 2011

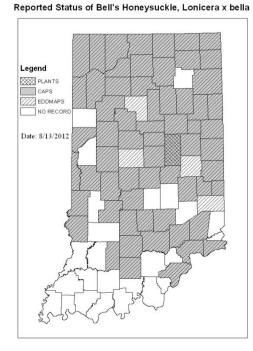
Edited by Alison Clements, Margaret David, Dong Lee, and Jacob Krebs, 9/21/12

1-b Invasion Status in Indiana

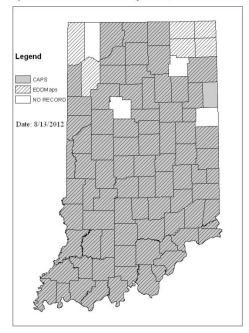
Evidence of invasion (forming self-sustaining and expanding populations within a plant community with which it had not previously been associated) must be provided. If not available in a published, quantitative form, this evidence must include written observations from at least three appropriate biologists.

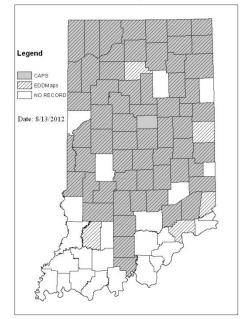
- Is species invasive ONLY when natural disturbance regime and scale have been altered? (e.g. where frequency, extent, or severity of fires have been reduced by human activity). If **YES** then go to questions 1-b 2.
 <u>If NO the species is invasive, go to Section II (below).</u>
- 2. Has this species ever been known to persist, following colonization, when the natural regime is resumed and the natural flora/communities recover? (e.g., is not an early successional species that only temporarily invades disturbed sites.)

If **YES** (or unknown) - the species is invasive, go to Section II (below). If **NO** (known not to persist) the species is currently not invasive in Indiana. Go to Section III-c to assess the species' potential for future invasion.



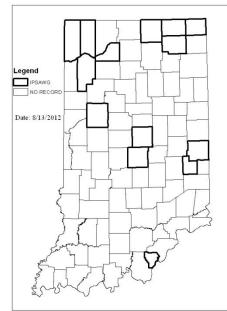


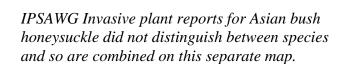




Reported Status of Morrow's Honeysuckle, Lonicera morrowii







Section II

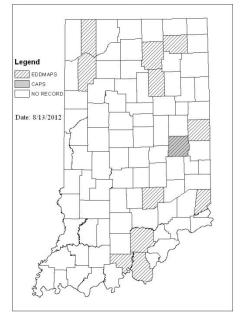
Ecological Impacts of Invasion

Impact Index

Known Impacts at WORST SITE(S) (without, or before, any control effort) II-a

Add up points for ALL impact statements (i through vi) that are true at the worst affected site(s) then go to question II-b. Evidence of impacts must be provided. If not available in published, quantitative form, this evidence must include written observations from at least three appropriate biologists, including specific Edited by Pia Marie Paulone, March 2011

Edited by Alison Clements, Margaret David, Dong Lee, and Jacob Krebs, 9/21/12



Reported Status of Tatarian Honeysuckle, Lonicera tatarica

locations of observations. Scientific names of impacted species (e.g., State-listed or native species with which hybridization occurs) must be included on the response form. If there is no evidence of an impact, then assign 0 points <u>unless</u> the impact is considered very likely (e.g., fixes N_2 in low nutrient soil that can change the flora) or the impact (except vi) has been demonstrated in similar habitats in states. In these cases assign 0.5 points.

There were 21 survey reports from 13 counties; 1 to 6 sites were reported on each form for a total of 50 sites.

		Points
ij	 Causes long-term, broad alterations in ecosystem processes changing the community as a whole (e.g. invasion of cattails changes hydrology, drying the site and allowing open aquatic systems to become forested). Prevents forest regeneration by suppressing native species and can alter hydrology (especially in wetland communities) (Woods, 1993; Luken & Goessling, 1995; Hutchinson, 1997; Batcher & Stiles, 2000; Hartman & McCarthy, 2007; Glenn et al., 2008). 	<u>15</u>
i	 ii) Has negatively impacted Indiana State-listed or Federal-listed plants or animals (choose one of the following): Displacement, death or hybridization has been documented AND occurs in at least 20% of known locations of the listed species, OR these effects occur in less than 20% of known locations of the listed species, but at least 4 different listed species are affected. <i>Twenty-three listed species were listed in reports as being displaced</i>. 	<u>12</u>
	Displacement, death or hybridization occurs in less than 20% of locations of the listed species OR impacts are considered likely because the listed and invasive species closely co-habit (e.g., compete for light).	4
i	 iii) Displaces or precludes native vegetation (affecting mortality and/or recruitment) by achieving infestations in the state that have at least 50% coverage of this species (as defined in the glossary) in the affected stratum that meet any of the following criteria: a) collectively add up to at least 10 acres b) are 5 infestations of at least 0.25 acres c) are 5 infestations that cover an entire localized community (e.g. sinkhole, seeps, fens, bogs, barrens, cliffs) d) are 5 infestations some of which are at least 0.25 acres and others of which cover entire localized communities. Several reported infestations were over 20 acres in size, so collectively > 10 acres. 	<u>12</u>
i	iv) Changes community structure in ways other than vegetation displacement (e.g., alters wildlife abundance, adds a new stratum, or increases stem density within a stratum by more than 5-fold). Adds new stratum to community (unnaturally dense shrub layer), decreases reproductive success of birds (G. Moore per. comm. as cited by Glenn & Clemant,	
	2008; Schmidt & Whelan, 1999).	<u>4</u>
v	v) Hybridizes with native Indiana plants or commercially-available species.	4
v	 vi) Covers over 15% of invaded stratum (but if 12 points were assigned for statement iii, do not assign points here) on > 10 acres in the state. Total points (place in worksheet page) 	3 e 9): <u>43</u>

II-b Range of Habitats in Which Species is Invasive

August 3, 2005 template version Forest: 1)Dry upland, 2)Dry-mesic upland, 3)Mesic upland, 4)Mesic floodplain, 5)Wet-mesic floodplain, 6)Wet floodplain, 7)Bluegrass till plain flatwoods*, 8)Boreal flatwoods*, 9)Central till plain flatwoods, 10)Dry flatwoods*, 11)Sand flatwoods*, 12)Southwestern lowland mesic flatwoods* Savanna: 13)Mesic savanna*, 14)Dry sand savanna*, 15)Dry-mesic sand savanna* Barrens: 16)Limestone bedrock*, 17)Sandstone bedrock*, 18)Siltstone bedrock*, 19)Chert*, 20)Gravel*, 21)Sand*, 22) Clay* Prairie: 23)Dry-mesic prairie*, 24)Mesic prairie*, 25)Wet prairie*, 26)Dry sand prairie*, 27)Drymesic sand prairie*, 28)Wet-mesic sand prairie*, 29)Wet sand prairie* Wetland: 30)Marl beach*, 31)Acid bog*, 32)Circumneutral bog*, 33)Fen*, 34)Forested fen*, 35)Muck and Sand flats*, 36)Marsh, 37)Sedge meadow*, 38)Panne*, 39)Acid seep*, 40)Calcareous seep*, 41)Circumneutral seep*, 42)Forest swamp, 43)Shrub swamp Lake: 44)Lake, 45)Pond 46)Low-gradient creek, 47)Medium-gradient creek, 48)High-gradient creek, 49)Low-Stream: gradient river, 50)Medium-gradient river, 51)Major river 52)Aquatic cave*, 53)Terrestrial cave*, 54)Eroding cliff*, 55)Limestone cliff*, 56)Overhang Primary: cliff*, 57)Sandstone cliff*, 58)Lake dune*, 59)Gravel wash*

Is this species known to be invasive in at least four habitat-types (note – rare habitat-types are marked with a * and count as 2 when adding) OR does it occur in at least one habitat-type of each of the terrestrial and palustrine/aquatic lists (palustrine/aquatic habitats are shown in **bold**) 8 *common habitats and 6 rare habitats.* 6*2=12+8=20

<u>If YES then multiply total score from II-a by 1.5</u> <u>then go to Section II-c (Below)</u> If NO then multiply total score from II-a by 1 then go to Section II-c (Below)

Place point total in worksheet, page 9.

II-c Proportion of Invaded Sites with Significant Impacts

Of the invaded sites, might any of the worst impacts [items i-v in section II-a] only occur under a few, identifiable, environmental conditions (i.e., edaphic or other biological conditions occurring in 1-10% of the sites)? Documentation of evidence must be provided for a **YES** answer.

If NO or NO SCORE on items i to v in section II-a then go to Section III If YES then go to Section A

Section III

Potential for Expansion

Potential Index

This section evaluates a species' actual and/or potential for expansion in Indiana. III-a <u>Potential for Becoming Invasive in Indiana</u>

1. Is information available on the occurrence of new populations of this species in Indiana over the last 5 years?

If **YES** then go to section III-b If **NO** go to Section III-c to estimate potential for expansion based on the biology of the species.

III-b. Known Rate of Invasion.

1. Was this species reported in more than two new discrete sites (e.g., lakes, parks, fragments of habitats at least 5 miles apart) in any 12 month period within the last 5 years?

If **NO** then P = Low; then go to Section IV

If **YES** then P = High; then go to Section IV

III-c. Estimated Rate of Invasion. This section is used to predict the risk of invasion for species that are 1) not currently invasive in the state, and 2) invasive in the state but for which no data on current rate of spread exists. These questions are based on Hiebert et al. 1995.

1. Does this species hybridize with any State-listed plants or commercially-important species? (E.g., exhibit pollen / genetic invasion.)

If **YES** then go to Section B If NO then go to question III-c 2.

2.	Add up all points from statements that are true for this species.	Points Points
i. A	bility to complete reproductive cycle in area of concern a. not observed to complete reproductive cycle b. observed to complete reproductive cycle	0 <u>5</u>
ii. N	Node of reproduction	
	a. reproduces almost entirely by vegetative meansb. reproduces only by seedsc. reproduces vegetatively and by seed	1 <u>3</u> 5
	cher and Stiles report that the bush honeysuckle "reproduces almost entirely by seed" es, 2000). Munger notes the lack of studies relating to vegetative reproduction (Mung	

iii Vegetative reproduction

111. Vegetative rep	production	
	a. no vegetative reproduction	<u>0</u>
	b. vegetative reproduction rate maintains population	1
	c. vegetative reproduction rate results in moderate increase in	
	population size	3
	d. vegetative reproduction rate results in rapid increase in	
	population size	5
iv. Frequency of s	sexual reproduction for mature plant	
	a. almost never reproduces sexually in area	0
	b. once every five or more years	1
	c. every other year	3
	d. one or more times a year	<u>5</u>
v. Number of see	ds per plant	
	a. few (0-10)	1
	b. moderate (11-1,000)	3
	c. many-seeded (>1,000)	<u>5</u>
	e in southern Wisconsin were found to have 3000 berries, and up to 20,000 see vical plant per year (Barnes cited in Glenn et al., 2008).	eds could be

vi. Dispersal ability	
a. little potential for long-distance dispersal	0
b. great potential for long-distance dispersal	<u>5</u>
Edited by Pia Marie Paulone, March 2011	
Edited by Alison Clements, Margaret David, Dong Lee, and Jacob Krebs, 9/21/12	

Long dispersal possible by birds (Ingold & Craycraft, 1983; White & Stiles, 1992; Batcher & Stiles, 2000; Bartuszevige & Gorchav, 2006) and deer (Vellend, 2002).

vii. Germination requirements	
a. requires open soil and disturbance to germinate	0
b. can germinate in vegetated areas but in a narrow range or in	
special conditions	3
c. can germinate in existing vegetation in a wide range of	
conditions	<u>5</u>
Specific germination requirements (such as cold or warm stratification; high or low, shade tole	erance)
differ among the species (Munger 2005) but as a whole this species can aerminate in a range	of

differ among the species (Munger, 2005), but as a whole, this species can germinate in a range of conditions and areas (Luken & Mattimiro, 1991; Batcher & Stiles, 2000; Munger, 2005; Glenn et al., 2008).

viii. Competitive ability

a. poor competitor for limiting factors	0
b. moderately competitive for limiting factors	3
c. highly competitive for limiting factors	5

c. highly competitive for limiting factors <u>5</u> These plants are: perennial, somewhat-shade tolerant, allelopathic, semi-evergreen (L. maackii), have high germination rates in a variety of soils (Fike & Niering, 1999; Batcher & Stiles, 2000; Hidayati et al., 2000; Laughlin & Uhl, 2003; Munger, 2005; Dorning & Cippolii, 2006; Herron et al., 2007; Glenn et al., 2008; Glenn & Clemants, 2008)

Total points for questions i – viii (place in worksheet page 9): <u>33</u>

Section IV	Difficulty of Management	Management Index
IV <u>Factors That Incr</u>	ease the Difficulty of Management	
	rom statements that are true for this species then go to S which a true/false response is not known.	Section V. Assign 0.5 point for
		Points
	techniques that would eliminate the worst-case effects	
Section	n II) have been investigated but none has been found.	15
ii) This sj	becies is difficult to control without significant damage	to native
species	because: it is widely dispersed throughout the sites (i.e	e., does not
occury	vithin discrete clumps nor monocultures); it is attached	to native
species	(e.g., vine, epiphytes or parasite); or there is a native p	plant which is
easily	nistaken for this invader in: (choose one)	
	\geq 50% of discrete sites in which this species grows;	10
	25% to 50% of discrete sites in which this species gro	ws. $\frac{10}{7}$
iii) Total co	ontractual costs of known control method per acre in fir	st year, including access,
person	nel, equipment, and materials (any needed re-vegetation	n is not included) > \$2,000/acre
(estimation)	ted control costs are for acres with a 50% infestation)	<u>5</u>
iv) Furthe	site restoration is <i>usually</i> necessary following plant co	ontrol to reverse
ecosy	stem impacts and to restore the original habitat-type or	to prevent
	diate re-colonization of the invader.	<u>5</u>
v) The tot	al area over which management would have to be condu	ucted is: (choose
one).	-	
,	\geq 100 acres;	<u>5</u>
Edited by Pia Marie Paulon	e, March 2011	
	Margaret David, Dong Lee, and Jacob Krebs, 9/21/12	

	August 3, 2005 template version < 100 but > 50 acres.	,
	< 50 but > 10 acres.	
	≤ 10 acres	1/
individu from pe	ng the first year of control of this species, it would be expected that al sites would require re-survey or re-treatment, due to recruitment rsistent seeds, spores, or vegetative structures, or by dispersal from the site: (choose one)	
	at least once a year for the next 5 years;	1(
	one to 4 times over the next 5 years;	(
:	regrowth not known	<u>(</u>
	in more than 20 discrete sites (e.g., water-basins, parks, fragments of east 5 miles apart).	:
spores,	The set of viable, independent propagules per mature plant (e.g., seeds, fragments, tubers, etc. detached from parent) is > 200 per year one or more of the following:	
А	the propagules can survive for more than 1 year;	
B	the propagules have structures (fleshy coverings, barbs, plumes, or bladders) that indicate they may spread widely by birds, mammals, wind or water;	
C	the infestations at 3 or more sites exhibit signs of long distance dispersal. Some possible indicators of long distance dispersal include: the infestation has outlier individuals distant [>50 yards]	
	from the core population; the infestation apparently lacks sources of	
	propagules within ¹ / ₄ mile.	
ix) Age at f 3 month	irst reproduction is within first 10% of likely life-span and/or less than	:

Section V

Commercial Value

Value Index

V-a <u>Commercial Value</u>

Does this species have any commercial value? If response is **NO** then V = 0 and Go to Conversion of Index Scores to Index Categories If response is **YES** then go to Section V-b

V-b Factors that Indicate a Significant Commercial Value

Add up all points from statements that are true for this species. Assign 0.5 point for each statement for which a true/false response is not known. (*There are several cultivars of the species—tatarica, Arnold Red, Zabelli, maackii, and straight up; the differences are very subtle.*)

Points

<u>10</u>

i) This species is sold in national or regional retail stores (e.g.,
WalMart, Home Depot, Publix).

August 3, 2005 template versionii) State-wide there are more than 20 commercial growers of this species.	7
iii) More than five growers in Indiana rely on this species as more than 10% of their production.	3
iv) This species has provided a crop, turf, or feed source (e.g., forage, nectar) that has been, or resulted in, a significant source of income for at least five farmers for over 20 years.	3
v) This species is utilized statewide.	<u>3</u>
vi) There are more than 100 retail seed outlets statewide Total points (place in worksheet page	3 9): <u>13</u>

Section A (from Section II-c)

A1 Can the habitats in which the worst-case ecological impacts occur (items i to v in Section II-a) be clearly defined as different from invaded sites where there are no such impacts (e.g., defined by edaphic or biological factors)? (If ecological impacts include negative effects on a State-listed species, then the specific habitats in which that State-listed species occurs must be clearly distinguishable from habitats in which it does not occur.)

If **NO** then return to Section III If **YES** then Go to question A2 and prepare such a site definition

A2 Can an estimate be made of the maximum distance that propagules (or pollen if hybridization is a concern) might reasonably be expected to disperse?

If **NO** then return to Section III If **YES** then prepare instructions for Specified and Limited Use based on maximum dispersal distance (e.g., may be acceptable for use in specific areas but not near habitats where impacts are high.) Reassess if the incidence of worst-case impacts increases above 10% or within 10 years, whichever is earlier. THEN resume the assessment at Section III to provide scores for the other indices.

Section B (from Section III-c or if Value = High and Impact = Medium)

B1 Are there specific circumstances in which this species could be used that would not be expected to result in escape and invasion? (E.g., foliage plants that are only used indoors and which can be reasonably prevented, by conspicuous labeling, from use or disposal in the landscape.)

If **NO**, then retain the previously derived Conclusion. If **YES**, then Acceptable for Specified and Limited Use where regulations and educational programs for penalties and enforcement of misuse exist. Reassess this species every 2 years.

Worksheet for Assessment

Section I:

Follow directions to different sections.

August 3,	2005	template	version
-----------	------	----------	---------

Section II:		
Impacts Point Total: 43 X (1 or $\underline{1.5}$) =	64.5	Impacts
Section III:		
Potential = High Medium or Low	33	Potential for Expansion
Section IV:		
Difficulty of Management Point Total:	37	Difficulty of Management
Section V:		
Commercial Value Point Total:	13	Value

Invasive Ranking Summary:

Invasive Ranking Summary	Score	
Ecological Impacts	64.5	
Potential For Expansion	33	
Difficulty of Management	37	
Total Score:	134.5 High	
<i>Rankings: Low < 45, Medium 45 – 80, High > 80</i>		

Literature Cited

Barnes, W. J. 1972. The autecology of the Lonicera X bella complex. Madison, WI: University of Wisconsin. 169 p. Dissertation.

Bartuszevige, A. & D. Gorchav. 2006, Avian seed dispersal of an invasive shrub, Lonicera maackii. Biological Invasions 8(5):1013-1022

Batcher, M.S. & S.A. Stiles. 2000. Element Stewardship Abstract for The Bush honeysuckles. The Nature Conservancy. http://www.imapinvasives.org/GIST/ESA/esapages/documnts/loni_sp.pdf>. [Accessed on Jun 24, 2012.]

Dorning, M. & D. Cippolini. 2006. Leaf and root extracts of the invasive shrub, Lonicera maackii, inhibit seed germination of three herbs with no autotoxic effects. Plant Ecology 184: 287-296.

Fike, J. & W. A. Niering. 1999. Four decades of old field vegetation development and the role of Celastrus orbiculatus in the Northeastern United States. Journal of Vegetation Science 10: 483-492.

Hartman, K. M. & B. C. McCarthy. 2007. A dendro-ecological study of forest overstorey productivity following the invasion of the non-indigenous shrub Lonicera maackii. Applied Vegetation Science 10: 3-14.

Herron, P. M. et al. 2007. Invasive plants and their ecological strategies: prediction and explanation of woody plant invasion in New England. Diversity and Distributions 13:633-644.

Hidayati, S. N. et al. 2000. Dormancy-breaking and germination requirements of seeds of four Lonicera species (Caprifoliaceae) with underdeveloped spatulate embryos. Seed Sci. Res. 10: 459-469.

Hutchinson, T.F. & J.L. Vankat. 1997. Invasibility and effects of Amur honeysuckle in southwestern Ohio forests. Conservation Biology. 11(5): 1117-1124.

Glenn, S., S. Clemants, & G. Moore. 2008. Invasiveness ranking system for non-native plants of New York: Edited by Pia Marie Paulone, March 2011 Edited by Alison Clements, Margaret David, Dong Lee, and Jacob Krebs, 9/21/12

Lonicera morrowii, L. tatarica, L. xbella. Unpublished. The Nature Conservancy, Cold Spring Harbor, NY; Brooklyn Botanic Garden, Brooklyn, NY; The Nature Conservancy, Albany, NY.

Glenn, S. & S Clemants. 2008. Invasiveness ranking system for non-native plants of New York: *Lonicera maackii*. Unpublished. The Nature Conservancy, Cold Spring Harbor, NY; Brooklyn Botanic Garden, Brooklyn, NY; The Nature Conservancy, Albany, NY.

Ingold, J. & M. Craycraft. 1983. Avian frugivory on honeysuckle (Lonicera) in southwestern Ohio in fall. Ohio Journal of Science. 3: 256-258.

Laughlin, D. C. & C. F. Uhl. 2003. The xeric limestone prairies of Pennsylvania. Castanea. 68: 300-316.

Luken, J. O. and D. T. Mattimiro. 1991. Habitat-Specific Resilience of the Invasive Shrub Amur Honeysuckle (Lonicera Maackii) During Repeated Clipping. Ecological Applications 1(1): 104-109.

Luken, J.O. and N. Goessling. 1995. Seedling distribution and potential persistence of the exotic shrub *Lonicera maackii* in fragmented forests. American Midland Naturalist. 133(1): 124-130

Munger, G.T. 2005. Lonicera spp. In: Fire Effects Information System. U.S. Department of Agriculture, Forest Service, Rocky Mountain Research Station, Fire Sciences Laboratory (Producer). <http://www.fs.fed.us/database/feis/> [Accessed on Jun 20, 2012].

Vellend, M. 2002. A pest and an invader: white-tailed deer (Odocoileus virginianus Zimm.) as a seed dispersal agent for honeysuckle shrubs (Lonicera L.). Natural Areas Journal. 22(3): 230-234.

White, D.W. & E.W. Stiles. 1992. Bird dispersal of fruits of species introduced into eastern North America. Canadian Journal of Botany. 70: 1689-1696.

Woods, K. 1993. Effects of invasion by *Lonicera tatarica* L. on herbs and tree seedlings in four New England forests. American Midland Naturalist. 130(1): 62-74.

Glossary

Anthropogenic disturbance. Human-induced disturbance (e.g., mowing) or human-induced changes in natural disturbance regime (e.g., changing the frequency, extent, or severity of fires).

Coverage. Visual or quantitative estimate of the relative amount of area in a stratum where the canopy of the nonnative species intercepts the light that would otherwise be available for other species in or below that stratum. Estimated cover may be dispersed or continuous in a site. Cover is usually measured when foliage is fully expanded. In the case of species that form a dense, continuous mat of rhizomes or stolons, the percent of the soil surface or upper level occupied by that root mat can be estimated as soil, rather than canopy, cover.

Disturbance. Mechanisms that limit biomass by causing its partial or total destruction.

Discrete sites. Disjunct habitat-types or fragments of habitats at least 1 mile apart that support invasive plant populations that likely arose by separate long-distance dispersal mechanisms.

Documentation of evidence. One publication including relevant, original research will suffice if data are specific to the taxon and zone(s) under evaluation. If such documentation is not available or needs to be up-dated, at least three individuals who have the expertise on the particular species and zone in question must be identified.

Federal- or Indiana -listed. Species that are listed by Federal laws or Indiana statutes or rules as threatened or endangered within the State of Indiana. This list with notes is available at http://www.state.in.us/dnr/naturepr/endanger/plant.htm

Formal Risk Benefit Analysis. Detailed economic studies of impact and management costs and commercial value for present and future infestations.

Invasive. A species that forms self-sustaining and expanding populations within a natural plant community with which it had not previously been associated (Vitousek *et al.* 1995).

Long-term alterations in ecosystem processes. Examples of ecosystem processes that could be altered: erosion and sedimentation rates; land elevation; water channels; water-holding capacity; water-table depth; surface flow patterns; rates of nutrient mineralization or immobilization; soil or water chemistry; and type, frequency, intensity, or duration of disturbance. For further explanation see Gordon (1998).

Native. Species within its natural range or natural zone of dispersal (i.e., within the range it could have, or would have, occupied without direct or indirect introduction and/or care by humans. Excludes species descended from domesticated ancestors) (Vitousek *et al.* 1995).

Natural areas. Natural areas: Areas with native plant communities supporting native plant and animal species, with long undisturbed soil systems, and hydrological regimes relatively intact or under restoration. Edges of historically or currently disturbed areas (roadsides, trails, adjacent to historically disturbed locations, etc.) should not be included in the assessment of invasion into natural areas. That invasion may have been facilitated by the edges, but has to have extended into the native communities for inclusion in this category.

Pollen or genetic invasion. When a native species is displaced by a non-native species through hybridization.

Stratum. A distinct layer in the architecture of vegetation (e.g., tree canopy or understory shrubs).